VISIONS IN PLANNING

Territorial planning needs a spatial translation. A vision in town planning practice must be materialized, having a size and a shape.

A planning vision can be supported by visual analogical models and will allow:

- To understand better the issues;
- To describe the issues and present them to others (citizens and outsiders);
- To help creativity and to find solutions;
- To transmit the ideas inside the team;
- To send messages to external patterns;
- To help decision-making and citizens participation.

This means a multiple purpose that influences the way of presenting the models. As a model is not the reality it is necessary to confirm the results by using simulation methods and looking both its <u>consistency</u> and <u>impacts</u>.

Consistency analysis has in view to translate the analogical model in terms of real facts and evaluate its possibility in terms of economy / financing and in all other needed resources – human resources, legal frame and others. Cash flow analysis can also help to see the real possibility of the proposed scheme.

Impacts studies have in view to understand and to evaluate the side-effects of main proposals and interventions. Negative impacts ought to be eliminated or reduced (minimized), while positive impacts have to be enhanced.

Through these exercises and tests the vision is being focused, and a political decision can take place. It is the FOCUSING stage.

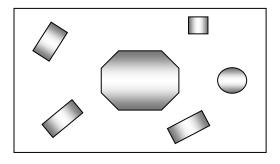
The search for visions and solutions, by professionals and by stakeholders' intervention, or even by citizens' participation, can bring <u>alternatives</u> and <u>conflicts</u>, or even completely new ideas.

The resolution of conflicts can be dealt by the 3^{rd} solution method, where professionals are asked to understand the points of view of all the partners and to build a completely new proposal – a solution or a vision for the future – that could be accepted by them, avoiding a compromise, looking for creative ideas.

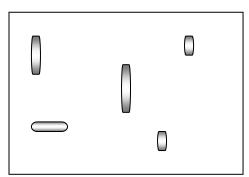
To get an agreement <u>it might be useful to step back</u> again and get a less focused image of the vision until it becomes consensual and then start a new focusing from a new starting point.

To get the maximum from the professionals' creative capacities it is wise to use not too elaborated models on the vision stage that will be developed later on.

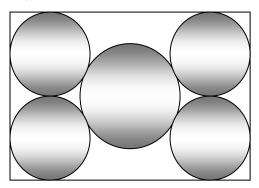
So, from a complex map of a city with 150.000 inhabitants, spread on a still rural landscape, one can represent them through the spaces of human meaningful communities.



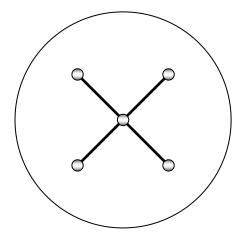
From the said representation one can get another easier scheme representing the central areas of the communities.



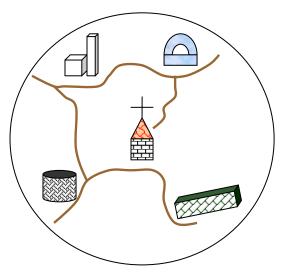
As a third step one can represent those central areas with a space which size will show the resident population attracted by each central area.



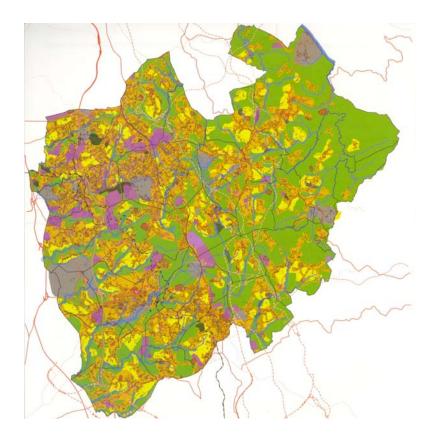
A fourth step could be the aggregation of some of these circles to underline the main structure of population settlement. On these simplified models it would be easier to apply a gravitational model to understand better the structure and the traffic flows.



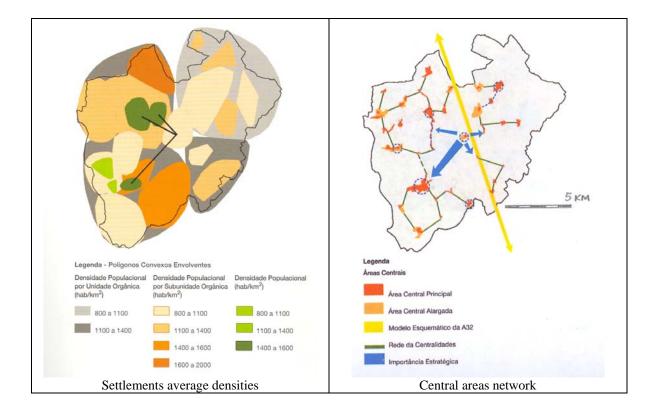
Getting now a sequential image of the territory one can think on building an image based on the Central Areas symbols and identities. Some tall buildings as land marks and some buildings with great personality could help to bring a sense of links and network structure that could be represented by an image suggesting different values. Our vision of the city future is represented by this image that underlines the most important items of the city, its territory and its main components.

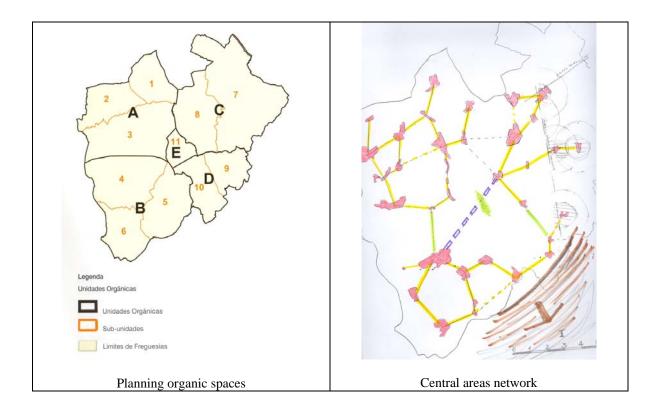


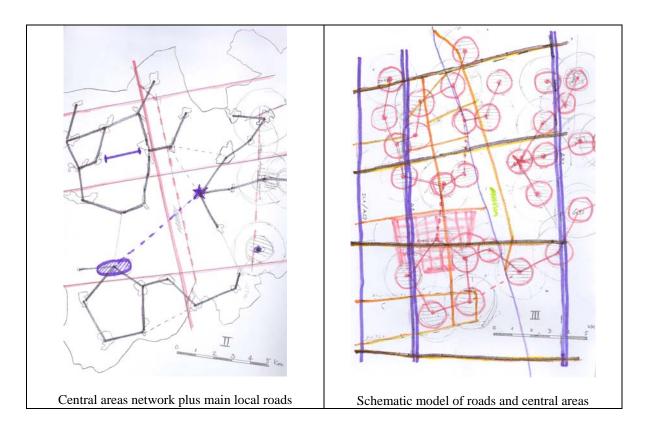
Example of visual presentation of maps for a 150.000 inhabitant's community municipal plan (structural scheme) that received a good acceptance from politicians and citizens as the main base for spatial development.

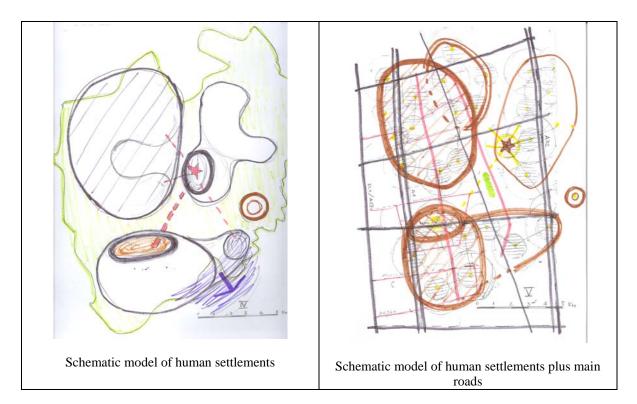












Manuel da Costa Lobo (Emeritus Professor of City and Regional Planning at the Technical University of Lisbon, Portugal)